experience the area's unique heritage. near the ruins to provide shelter and a new way to the fires. Plans are underway to build a similar hut scenic backdrop for a picnic before it was lost in area, the striking timber and tin strip hut was a Built in 1937 by the last active gold miner in this

along the lightly marked trail, accessed by foot only. gold mining days. The Four Mile Hut ruins are 750m trail, where you can spot faint remnants of the area's follow for 1.3km to reach the Four Mile Hut access Turn right at the junction with Tabletop trail and

a great option for horse riding and mountain biking flame robins and brown falcons. This track is also spring - keep an eye out for wedge-tailed eagles, everlasting daisies. Birds are active in autumn and

including golden-stemmed billy buttons and orange The open plains are awash with wildflowers in summer,

and Mount Jagungal. sub-alpine grasslands with views of Tabletop Mountain Radio Tower. Further along, the trees open up on to vast winding through snow gum forest to Mount Selwyn Resort carpark, along the access trail behind the resort, Wond nywled ent from the Selwyn Snow

and an insight into the area's history. rewarded for your efforts with stunning alpine scenery Mile Hut is still well worth a visit. Follow the track and be Although badly damaged by the 2019-20 fires, Four



10km return, 3.5-4.5 hours

3 Four Mile Hut walk and ride





and the population of this remote mountain town fell to harsh winters and falling gold finds, they had given up, 1860 hoping to strike it rich. Within a few years, after and up to 8000 prospectors flocked to the town in to one of the shortest gold rushes in Australian history, remnants of excavating equipment. Kiandra was home easily identified by the tailing mounds and rusty

been constructed near its former location. The base of Matthews Cottage. A replica of the original cottage has Follow the track as it winds towards the site of

residence, ski chalet, hotel and bar. One of the holding served not only as a courthouse, but also as a private Start your walk at Kiandra Courthouse that has

precinct still has fascinating stories to tell of pioneering many of its historic buildings have been lost to fire, the heritage on this short, self-guided walk. Although Step back in time and explore Kiandra's unique



1.2km loop, 30 mins -1 hour





Always check the weather before leaving and change your plans if bad weather is approaching.

Think about filling in a trip intention form and hiring a


Visit: nationalparks.nsw.gov.au/alpine-safety

Yarrangobilly Caves Visitor Centre - Ph: (02) 6454 9597 Snowy Region Visitor Centre - Ph: (02) 6450 5600 Khancoban Visitor Centre - Ph: (02) 6070 8400 Visit: nswparks.info/selwyn

For more information visit

Cover photo: Three Mile Dam. Photo: Murray Vanderveer

Department of Planning and Environment Locked Bag 5022, Parramatta NSW 2124 Email: info@environment.nsw.gov.au Website: www.environment.nsw.gov.au ISBN 978-1-922975-68-3 EHG2023/0076 March 2023



Bring your walking shoes and wander through the Australia's high country. offer, there's something for everyone in this part of Steeped in heritage, with year-round activities on fishing spots of central Kosciuszko National Park. the perfect base to explore the walks, rides and top Nestled between Cooma and Tumut, Selwyn area is

the area's gold mining days on Four Mile Hut walk or in

Three Mile Dam. History buffs can explore remnants of sit by the water's edge and enjoy a spot of fishing at

heath and snowgrass flats along Goldseekers track or

Kiandra and Selwyn walks

20 bushfires, and the buildings remain closed while

has incredible tales to tell of life in the high country during

Discover Kiandra's gold rush heritage, and enjoy summer

birthplace of snow skiing in Australia, this historic town

wildflowers and birdwatching along easy tracks. The

Much of the township was damaged in the 2019-

the 1800s and early 1900s.

and rides

Staying safe

Be aware of the risks and take responsibility for your own safety and the safety of any children in your care. Remember to plan ahead. Choose your walks and activities to match your stamina and fitness level. Travel with others and tell someone where you're going and when you'll be back.

Personal Locator Beacon from one of our visitor centres. Phone coverage in the park is patchy and cold can affect

General enquiries

Tumut Visitor Centre – Ph: (02) 6947 7025



nationalparks.nsw.gov.au or call 1300 072 757 (13000 PARKS)

Published by:







Australian Alps walking track



The Australian Alps walking track is a 655km longdistance walk from Walhalla, in Victoria, to Tharwa, near Canberra. Recommended for experienced, self-sufficient hikers only.

There are several points in Kosciuszko National Park where you can access the Australian Alps walking track, to walk a shorter section. Contact Tumut Visitor Centre for more information, including maps

Accommodation and campgrounds

Outside winter, you can spend the night at historic Currango Homestead. Year-round accommodation is available at Yarrangobilly Caves House.

There are also pienty of campgrounds with a range of facilities in this area of the park, including:

- Three Mile Dam campground
- Bullocks Hill campground
- Denison campground Rocky Plain campground
- Wares Yards campground
- Ghost Gully campground
- Old Snowy campground
- Long Plain Hut campground • Cooinbil Hut campground
- O'Hares campground

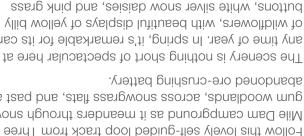
For more information or to book, call 1300 072 757 or visit: nswparks.info/campkosci

Nearest services

The nearest fuel and food supplies are located at Adaminaby, Cooma, Talbingo, Tumut and Tumbarumba. any time of year. In spring, it's remarkable for its carpet The scenery is nothing short of spectacular here at abandoned ore-crushing battery. gum woodlands, across snowgrass flats, and past an Mile Dam campground as it meanders through snow Follow this lovely self-guided loop track from Three 3km loop, 1-2 hours







cross-country skiing or snowshoe track, exciting

trigger plants. In winter, it becomes a pristine alpine

Grade 3

2 Goldseekers track

enough to satisfy any snow-lover.

From here the walk leads to the old gold diggings,

an earlier chimney can also be seen.

cells can be seen at the back of the ruin.

life in the 1800s and early 1900s.

Winter access and closures


Walking tracks and riding trails may be affected by snow during winter. Several areas of northern Kosciuszko National Park are closed to vehicle traffic from the June to October long weekends

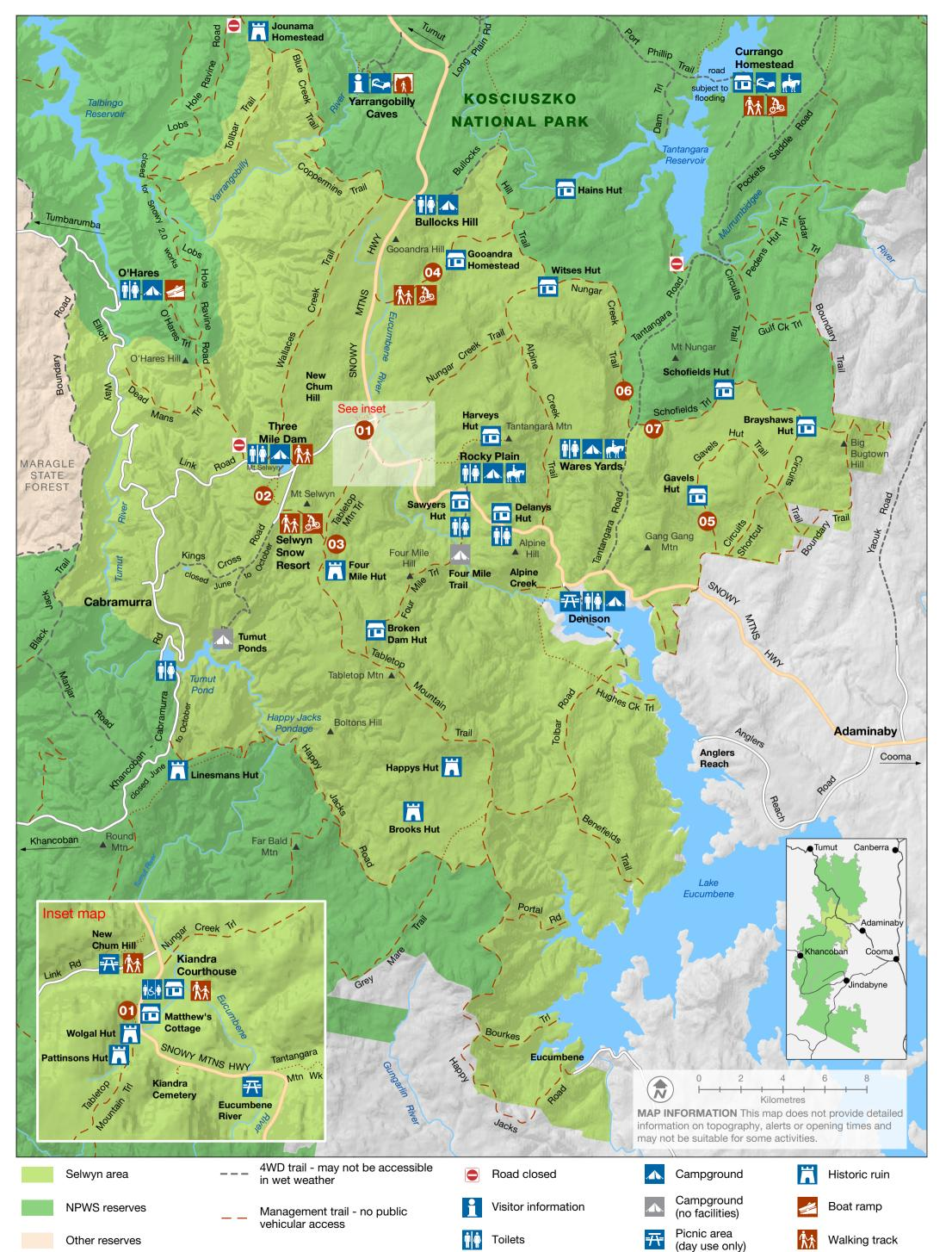
Before you set out, it's a good idea to contact Tumut Visitor Centre and check park alerts for updates or closures that may affect your visit to the Selwyn area.

Ph: (02) 6947 7025 or visit: nationalparks.nsw.gov.au/alerts

Caring for your park

- Mountain biking and horse riding are permitted on all public roads and most management trails in the
- Bike riders please slow down. Give way to walkers and horses. Wear a helmet.
- Please stay on formed trails.
- Take water to the horse hard hooves destroy stream
- Use only weed-free feed.
- Small groups, 4-8 horses, is best.
- Observe all fire restrictions and never leave fires unattended. Extinguish fires completely with water before you leave. Consider using gas stoves instead of solid fuel for cooking.
- Bury toilet waste well away from water courses and public areas.
- All plants and animals in the national park are protected. Damage to, or removal of any plants or animals is an offence.
- Domestic pets, firearms and chainsaws are not permitted in the national park.





Historic hut

Campground with

facilities for horses

Mountain bike trail

Caves

Accessible toilets

Accommodation

..... Walking track/Shared use track

Featured walking track

or mountain bike trail

Highway/Sealed road

Unsealed road - may not be

accessible in wet weather

High country plains walks and rides

The high plains and mountain woodlands east of the highway boast a network of summer trails to explore on foot, by bike or by horse. Discover the pioneering heritage of the NSW high country as you take in the beauty of this vast sub-alpine environment. If you visit in spring and summer, you'll be treated to the sight of the rolling plains covered in a dazzling display of native wildflowers.

Topographic maps

- Tantangara 1:25 000
- Denison 1:25 000

4 Googndra Homestead walk and ride

9.4km return, 3.5 hours

This day walk, or moderate ride, begins at the Gooandra trail head, where it meets the Snowy Mountains Highway, around 6km north of Kiandra. Please note there may be Snowy 2.0 works at the trail head.

Follow the trail across the Eucumbene River and through sub-alpine frost hollows on the Kiandra Plain. You'll pass historic Six Mile Gold Diggings, circa 1864, and the headwaters of Gooandra Creek, before reaching the sign posted intersection with the footpad to Gooandra Homestead.

Gooandra was built in 1913. Around 12,000 sheep were held on this lease, along with a woolshed and yards. The area's pioneering history goes back to the Kiandra gold rush, and you can still see the remnants of a miner's hut built in 1864, about 20m away. This structure is believed to be the oldest in Kosciuszko National Park.

5 Gavels and Brayshaws **Hut loop**

27km loop, 9 hours (all huts)

Grade 4

Snowy Mountains Highway to:

Gavels Hut: 5.5km one-way, 2 hours

Brayshaws Hut: 16km one-way via Gavels Hut trail

Start at Boundary trail, off the Snowy Mountains Highway, near the park entrance. Gavels Hut is 5.5km north of the highway. Turn left at the junction onto Gavels Hut trail.

There are some narrow tracks with steep climbs and descents along this ride, or Grade 4 walk. In the southern part of the ride you'll head through snow gums, mountain gum and alpine ash forests that open onto the expansive Nungar Plain.


After reaching Gavels Hut you can choose to return the way you came. Or the more adventurous can continue north on the trail that skirts the grassy plain, until you reach Circuits trail. Turn left towards Brayshaws Hut, which is 3.7km along the trail. Keep an eye out for rednecked wallabies, flame robins, and grey shrike-thrush, which are often seen in this area.

If you're equipped for an overnight walk, you can head directly back to Snowy Mountains Highway via Circuits shortcut trail, which is 10.8km from Brayshaws Hut.

Gavels Hut: Built 1931, this quaint timber and corrugated iron-clad hut looks over the Nungar Plain. James T. Gavel leased the area in the 1930s as summer pasture for 4000 sheep.

Brayshaws Hut: Built in the 1950s, this tiny 2m x 3m weatherboard hut was originally a washroom and laundry for the Venables family of Adaminaby.





6 Nungar walk and ride

23km return, 8 hours

Grade 3

Start at Nungar Creek trail, which is 8km along Tantangara Road from Snowy Mountains Highway. Witses Hut is 11.5km along the trail.

There are some narrow tracks with steep climbs on this undulating ride, or Grade 3 walk. The southern part of the ride travels and descends alongside the winding Nungar Creek to the Tantangara Dam trail intersection. Keep an eye out for red-necked wallabies and wedge-tailed eagles. You'll pass through sub-alpine woodland and plains and see evidence of the 2003 and 2007 wildfires as you approach Witses Hut. Return the same way.

Extra sections: From Witses Hut you can create a through trip by continuing south-west along Nungar trail for an extra 11.5km, to the Snowy Mountains Highway at Kiandra. You may get wet feet crossing the Eucumbene River near the highway.

Witses Hut: This vertical slab hut was built around 1952, on what was once Tantangara Station, using timber from Tantangara Homestead (circa 1880s).



21km return, 7 hours

Schofields trail head to:

Schofields Hut: 6km one-way, 2 hours

Circuits Hut: 10.5km one-way, 3.5 hours

This easy to moderate ride, or Grade 4 walk, starts at the Schofields trail head on Tantangara Road. Schofields Hut is 6km along Schofields trail, crossing Nungar Creek. Circuits Hut is 10.5km from Tantangara Road, following Schofields then Circuits

For a longer ride, continue along Circuits trail to the intersection of Pedens trail. From here you can start the moderately difficult Murrumbidgee ride or ride down to the intersection with Tantangara Road and organise a car shuffle.

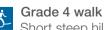
Schofields Hut: The simple hut is best known for its 16-pane window.

Circuits Hut: Built in 1938, this pretty weatherboard hut is more like a house, with 4 rooms and a verandah. It sits among mature black sallees overlooking the Gulf Plain. Circuits Hut was part of only 3 freehold grazing properties in what is now Kosciuszko National Park.

Walking grades



Grade 3 walk
Gentle hills, formed track with some obstacles, sign posted with occasional steps. Some bushwalking experience recommended.



Short steep hills. Sign posted rough track with occasional steps and many obstacles. Recommended for experienced bushwalkers.



Short steep hills. Rough unformed track with occasional steps and limited signage. Recommended for experienced bushwalkers.